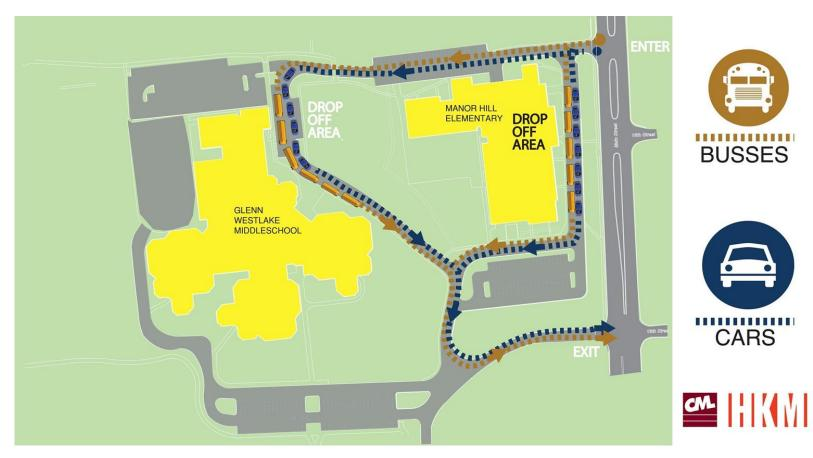


# LOMBARD SCHOOL DISTRICT 44

#### **CONNECT 44 CENTER**

### EXISTING TRAFFIC PATTERNS





#### **PROPOSED** MANOR HILL AND WESTLAKE TRAFFIC MOTIONS





# PROPOSED CONSTRUCTION TRAFFIC





# PROPOSED PARENT DROP OFF LOCATIONS

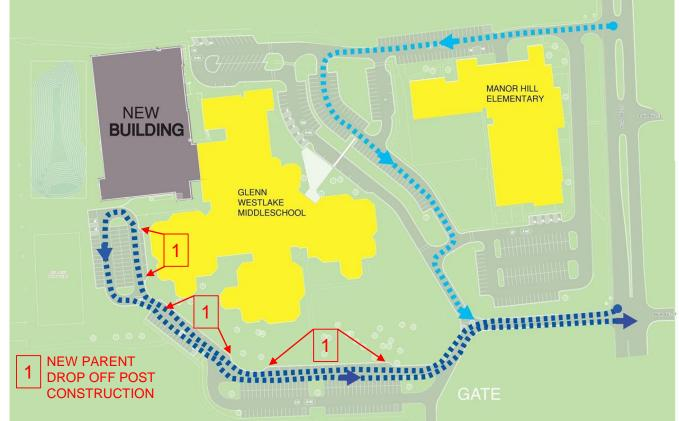



- 1. PROPOSED WESTLAKE PARENT DROP OFF OPTIONS FOR POST CONSTRUCTION.
- 2. OPTION 1 ALLOWS PARENTS TO ENTER AND EXIT AT THE 16TH STREET TRAFFIC SIGNAL UPON COMPLETION OF CONSTRUCTION.

**OPTION 1** 

**OPTION 2** 





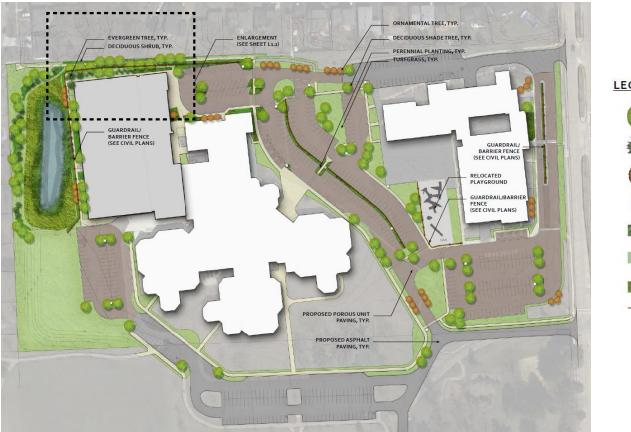


1" = 30'

**PROPOSED** 

# PROPOSED LANDSCAPE PLAN



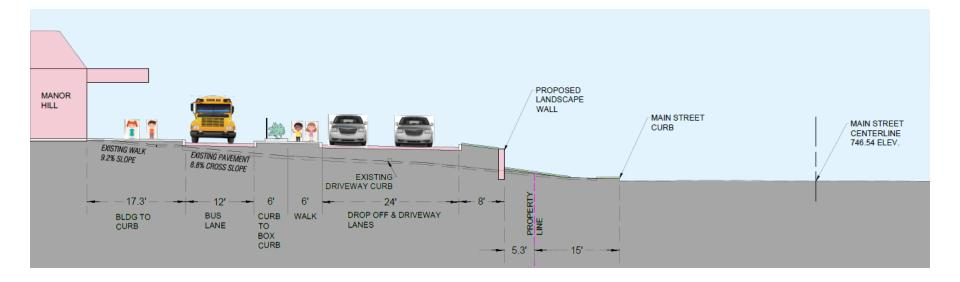


LEGEND DECIDUOUS SHADE TREE EVERGREEN TREE ORNAMENTAL TREE DECIDUOUS SHRUB PERENNIAL GROUNDCOVER TURFGRASS LAWN NATIVE PRAIRIE SEEDING GUARDRAIL /

FENCE

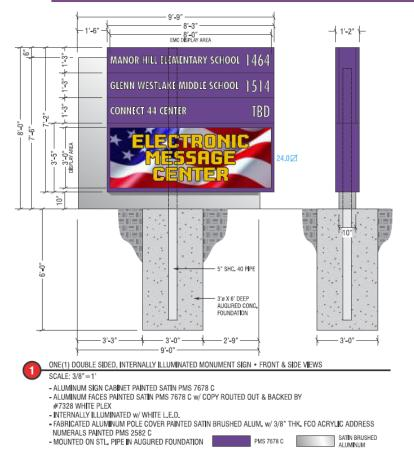
#### MANOR HILL ENTRANCE DRIVE CROSS -SECTION

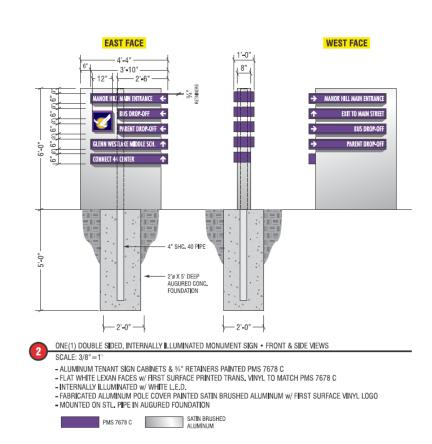




# PROPOSED DIRECTIONAL SIGNAGE







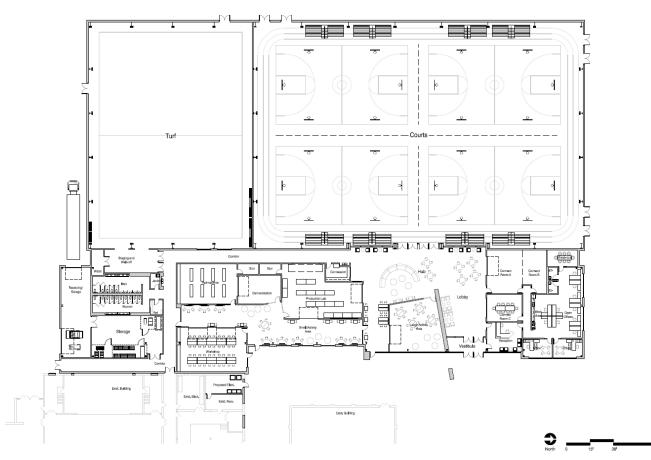
### PROPOSED LANDSCAPE DETAIL





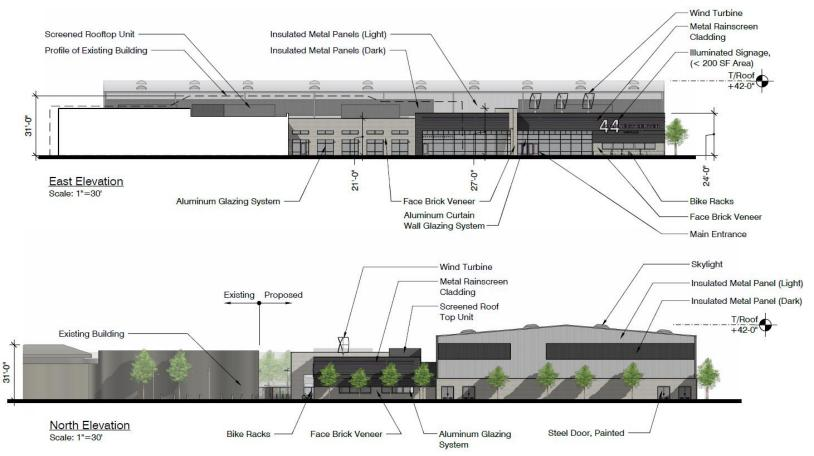
# PROPOSED FLOOR PLAN





## PROPOSED BUILDING ELEVATIONS-1





# PROPOSED BUILDING ELEVATIONS-2



